

Federal Agency for Cartography and Geodesy

## Status of EPN Real-Time Activities

Wolfgang Söhne

#### Contents

- Real-Time Data
- Real-Time Products
- From a Product to a Service
- Conclusions and Outlook



### **Real-Time Data**

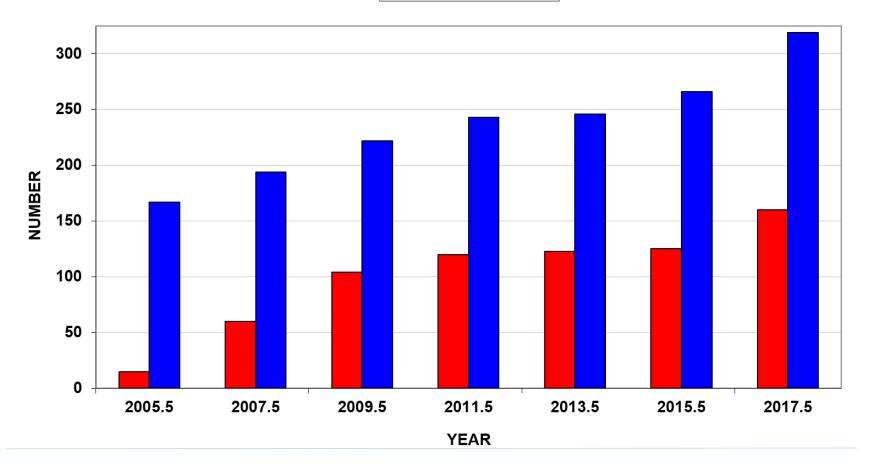
- Number of RT stations still on the level of approx. 50 %
- Step from RTCM 3.0/3.1 to RTCM 3.2/3.3 ongoing
  - > 7 message types (6 and 7 high resolution)
  - E.g. 1071-1077 for GPS, 1081-1087 for GLO, 1091-1097 for GAL
  - Request for 1074/5, 1084/5, 1094/5
- Introduction of long mountpoint names
  - "white paper" presented at IGS workshop
  - > E.g. VAA20 → VAA200FIN0
  - "0" at char. 9 for the "legal" or most common RTCM stream



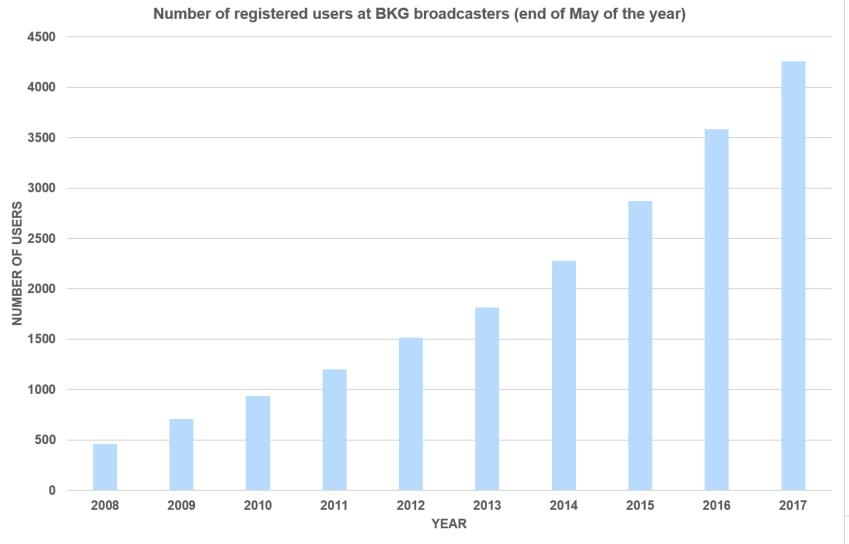
### **Real-Time Stations**

Total number of EPN stations and number of EPN real-time stations

# EPN RT stations # EPN stations

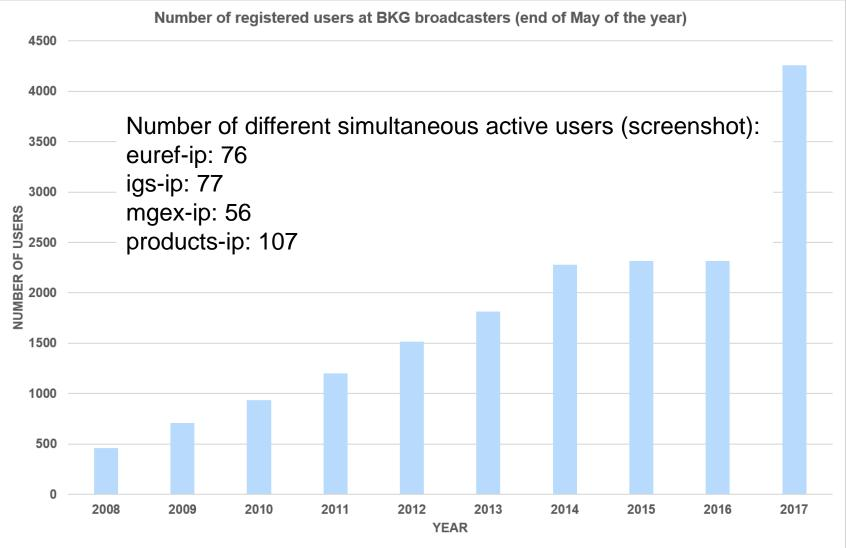


### **Real-Time User Registrations**



Cartography and Geodesy

### **Real-Time User Registrations**



🕼 🚺 Cartography and Geodesy

### **Real-Time Products**

- Large variety (21) of individual orbit and clock correction streams CLKmn: 8 ACs (BKG, CNES, DLR, ESOC, GFZ, GMV, NRCan, Wuhan) with CoM and APC solution and variants
- Different Broadcast ephemeris streams RTCM3EPH\_...
- Combined solutions IGCmn, IGSmn with CoM and APC
  - IGC01: combined GPS, CoM (ESOC)
  - IGS01: combined GPS, APC (ESOC)
  - IGS02: combined GPS, 8ACs, APC (BKG)
  - IGS03: combined GPS+GLO, 5 ACs, APC (BKG)



#### Real-Time Products – Latency

45 40 35 30 SECONDS 25 20 15 10 5 0 CLK00 CLK10 CLK10A CLK10B CLK11A CLK11B CLK15 CLK16 CLK20 CLK24 CLK25 CLK30 CLK35 CLK50 CLK52 CLK53 CLK70 CLK71 CLK80 CLK81 CLK90 CLK93 LOU00 LOU10 IGS02 GS02A GS02B IGS03 IGS03A IGS03B EUREF01 CLK01 CLK11 CLK21 CLK22 CLK31 CLK51 CLK91 CLK92 IGS01 IGC01 EUREF02 SIRGAS200001 SIRGAS200002

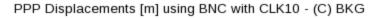
Mean latency of clock product streams of caster products.igs-ip.net with 5 minutes sampling over three hours with BNC2.12.3 (Oct, 18)

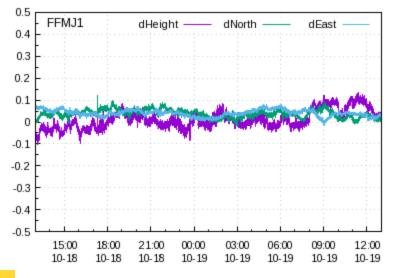
mean stdev

PRODUCT STREAM

#### **Real-Time Products - Monitoring**

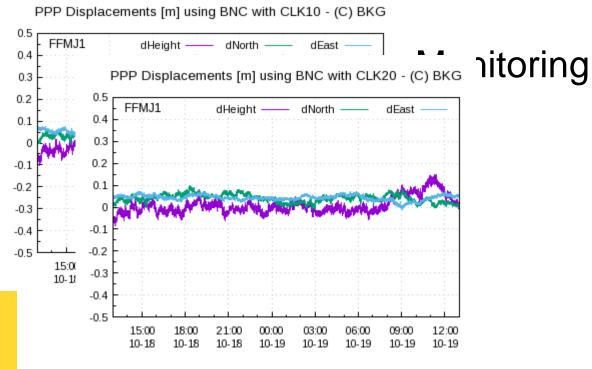




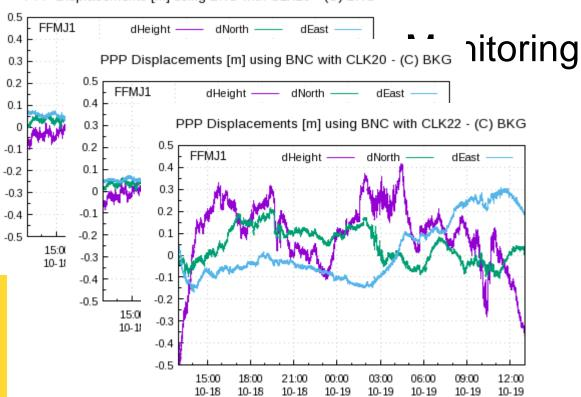


#### Monitoring



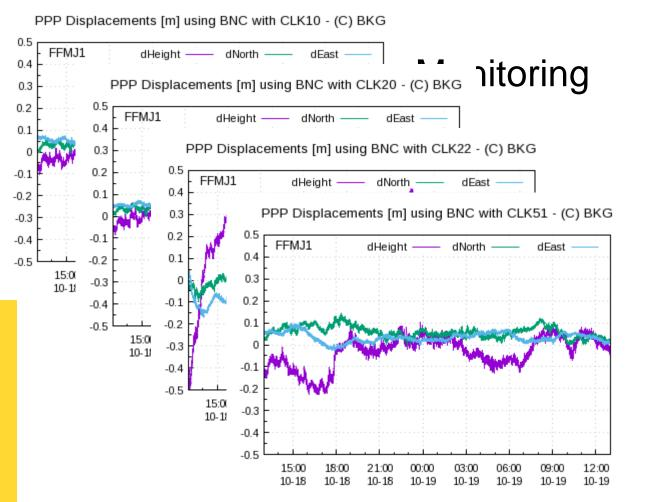


Federal Agency for Cartography and Geodesy

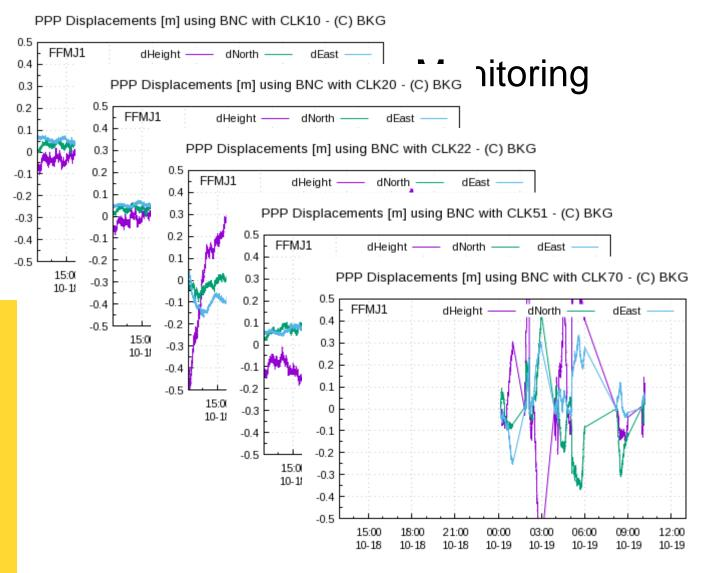


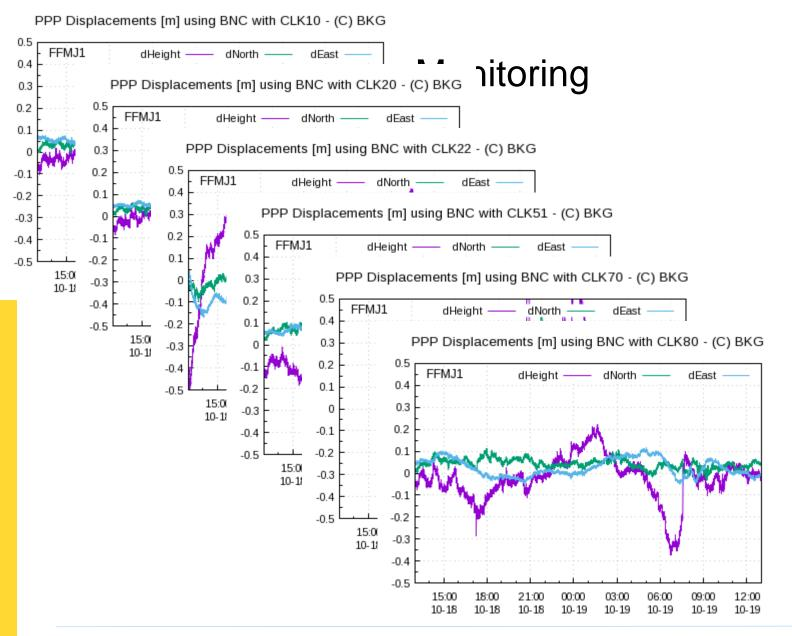
PPP Displacements [m] using BNC with CLK10 - (C) BKG

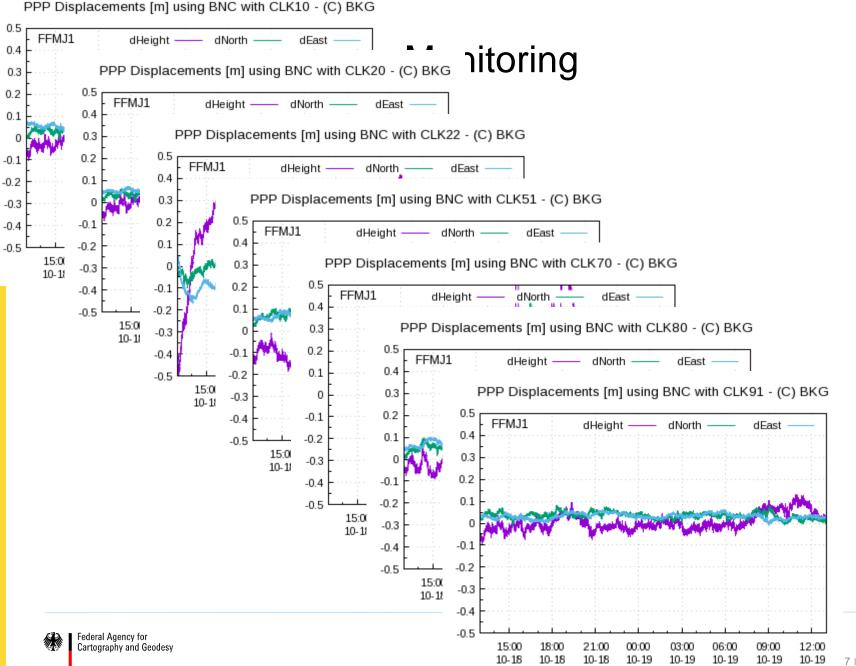




Federal Agency for Cartography and Geodesy

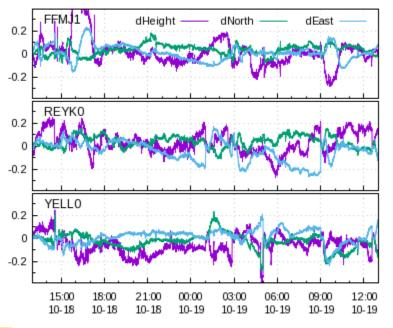






7 | Page 19

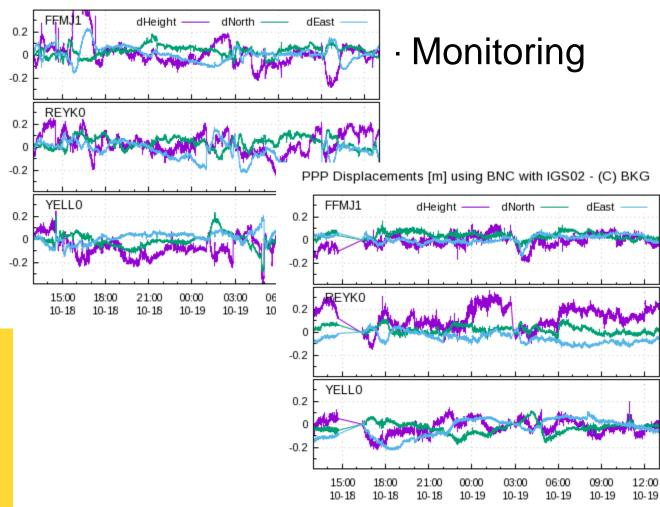
PPP Displacements [m] using BNC with IGS01 - (C) BKG




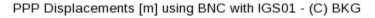
#### Monitoring



PPP Displacements [m] using BNC with IGS01 - (C) BKG









## **Positioning Service**

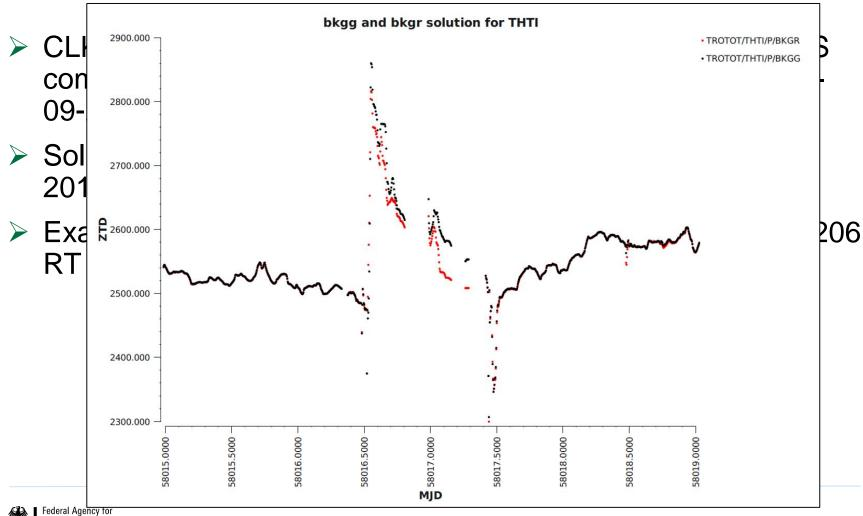
- Since 2017 BKG has been running a R&D project on the development of a positioning service for the federal administration
- First step (work package): critical review of existent structure, processing chain, products, tools, …
- Is International GNSS Service Real-Time Service (IGS RTS) offering a service?
  - IGS RTS is offering RT data and RT products on a "best effort" basis
  - Description of data and products can be found with some effort (different aspects found in different places)
  - Summary of combination results contains some information about precision, mainly for the provider himself, with some delay
  - Monitoring, if any, takes place at different places
  - (Real-time) Information to the user about e.g. downtime, degradation, changes doesn't exist or just rudimentary

## Positioning Service – example

- CLK20 individual solution included again in GPS+GLONASS combined orbit and clock correction stream IGS03 on 2017-09-20
- Solution was erroneous from 2017-09-20, ~ 12 UTC until 2017-09-21, ~ 12 UTC (58016.5-58017.5), degrading the combined solution
- Example shows the effect on BKG's contributions to COSTES1206 RT campaign



### Positioning Service – example



Cartography and Geodesy

## **Positioning Service**

#### A Positioning Service must contain

- Risk analysis (at least internal)
- Real-Time Monitoring system with real-time information about each element of the processing chain
- Product description with key features and key numbers
- User interaction with short reaction time

**.**...



## **Conclusions & Outlook**

#### Real-Time Data

- RT stations to keep the pace with overall EPN station evolvement
- Homogeneous distribution of users to broadcasters still an issue
   → possibly open EPN RBCs to MSM, to global, to products?

#### Real-Time Products

- No "real" EUREF / EPN RT product(s)
- Standardisation of SSR in RTCM SC104 delayed

#### RT PPP Software

- BNC new version 2.13 close to final
- G-nut/Tefnut open source, download available
- RTKLIB new version 2.4.3 (beta) available development stopped?



# Thank you for your kind attention!

#### Contact:

Federal Agency for Cartography and Geodesy Section G2 Richard-Strauss-Allee 11 60598 Frankfurt, Germany

contact person Wolfgang Söhne wolfgang.soehne@bkg.bund.de www.bkg.bund.de Tel. +49 (0) 69 6333-263

