

EPN Reprocessing Activities: A Summary

Christof Völksen

Bavarian Academy of Science and Humanities Project Geodesy and Glaciology



EUREF Analysis Centres Workshop Brussels 2017

BAW Motives for Reprocessing

During the period 1996 to 2017 different reference frames were realised, different standards and models applied, software changes and other things, which caused inconsistencies in the coordinate time series.

In order to avoid these inconsistencies one needs:

- One reference frame for the entire period of time
- Consistent standards and conventions are required, e.g. Antenna-PCV, Trop.-Models, IERS conventions, etc.

Results:

- Reducing inconsistencies in the time series of coordinates and troposphere parameters
- Will improve the quality of the velocity/deformation field
- Reprocessing of GNSS data is the optimal tool for studying geodynamics (Reprocessing is today a common approach for crustal deformation studies)



BAW Reprocessing Activities in the past 15 Years

Year	Group					
2002	University of California, R. Nikolaidis; (1991-2002)					
2006	Potsdam Dresden Group (PDR05), 1992-2005					
2007	BEK: subnetwork of the EPN (PDR05),1996 – 2005					
2008	MUT/ROB: entire EPN-Network (PDR05),1996 - 2006					
2008	IGS Repro1 (IGS05), 1994 – 2007 → ITRF2008 ACs: CODE, EMR, ESA, GFZ, JPL, MIT, NGS, PDR, SIO					
2009	EPN-Repro1 (IGS05), 1996 – 2007 (Jan.) (834-1408)					
2013	IGS Repro2 (IGb08), 1994 – 2013 → ITRF2014 ACs: CODE, EMR, ESA, GFZ, GRGS, JPL, MIT, NGS, SIO					
2013	EPN-Repro2 (IGb08), 1996 – 2013 (834 – 1771)					

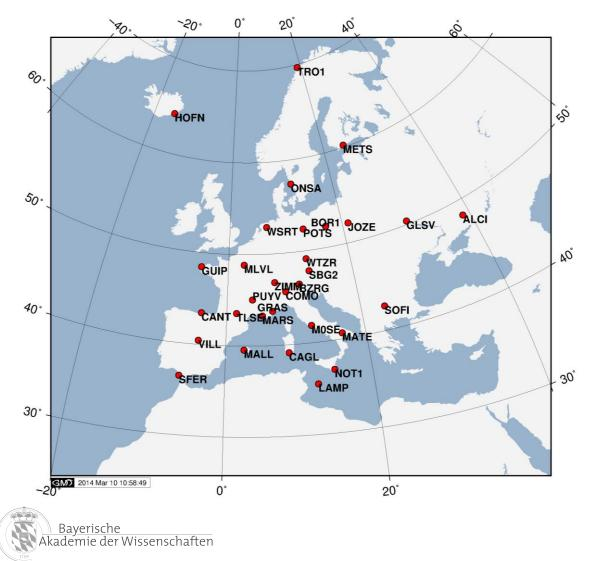




- Started in 2009 and finished by 2012
- Contributions from almost each AC
- Regional network strategy applied by using reprocessed Orbits
- Available Orbit Products realized in the IGS05
 - PDR05 (Potsdam-Dresden-Reprocessing)
 - JPL (Repro1)
 - IGS Repro1, combination of available reprocessed products
- Performing a benchmark test for optimal estimation of processing strategies (Pilot Phase)
- Covering data between 1996 and 2007 (Jan.)



BAW Benchmark: Test of the strategies



GNSS	#
GPS	32
GLONASS	21
Galileo	19

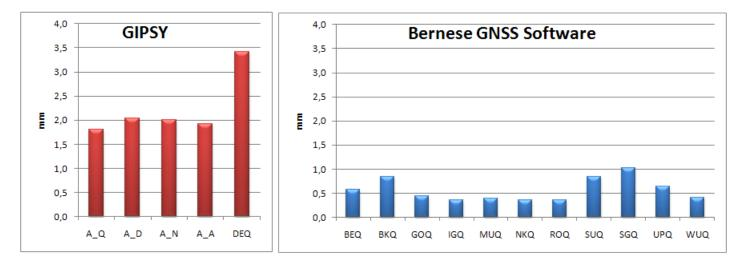


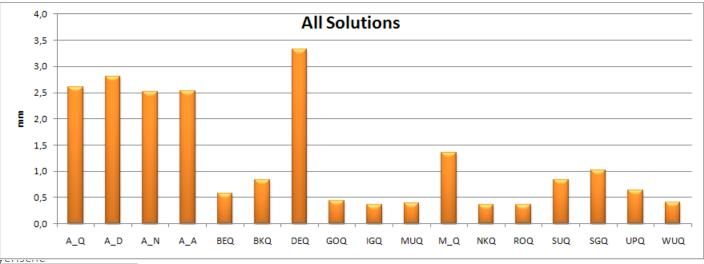
- Data were submitted by all participating AC by the end of 2011
 - Daily coordinates and ZTDs (1996-2006)
 - Weekly coordinates (1996 2006)
- Contributions from14 AC
- Combination of the weekly coordinates was performed by the EPN Analysis Coordinator (H. Habrich / BKG)
- Combination of the troposhere parameters (ZTD) by the EPN Troposphere Coordinator (W. Söhne / BKG)
- Multi-Year solution provided by the Reference Frame Coordinator (A. Kenyeres) using CATREF





RMS after Combination (Benchmark Test) (EPN-Repro1)

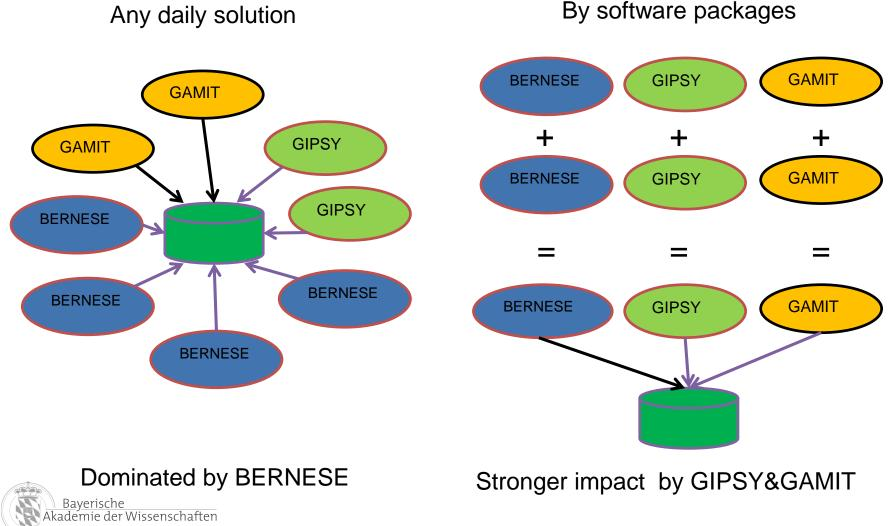




Akademie der Wissenschaften

EUREF Analysis Centres Workshop Brussels 2017

BAW Combination of the Daily Solutions



EUREF Analysis Centres Workshop Brussels 2017



- Introduction of the IGb08 required a new reprocessing campaign (EPN-Repro2)
- Activities in parallel to IGS Repro2, similar approach e.g.:
 - Implementation of the new IERS conventions
 - Higher order correction terms for the ionosphere
- Delayed until reprocessed products were available
- EPN uses individual calibrations while IGS uses type mean PCV
- A smaller group of ACs participates in EPN-Repro2
- GNSS observations provided by the historical archive centre at EPNCB (mandatory)





GNSS Analysis Centres (ACs):

Full Network:

- <u>Centro di Geodesia Spaziale</u>, Italy (ASI) **GIPSY**
- <u>Geodetic Observatory Pecny</u>, Czech Republic (GOP) Bernese
- Military University of Technology, Poland (MUT) GAMIT

Sub network:

- Instituto Geografico National, Spain (IGE) Bernese
- Swisstopo, Switzerland (LPT) Bernese

Combination of daily Normal Equations (Analysis Coordinator):

Military University of Technology, Poland (MUT)

Combination of Troposphere Parameters (Troposphere Coordinator):

Centro di Geodesia Spaziale, Italy (ASI)

Multi-Year-Combination (Reference Frame Coordinator):

• Satellite Geodetic Observatory, Budapest SGO

Bayerische Akademie der Wissenschaften



Available Solutions for EPN-Repro2

	AS0	GO0 GO2 GO4	IG0	LP0	LP1	MUO	MU1	MU4		
SW	GIPSY 6.2	BSW 5.2	BSW 5.2	BSW	BSW 5.2		GAMIT 10.5			
GNSS	G	G	G G + R G + R		⊦ R	G				
SOLUTION TYPE	PPP	NET	NET	NET		NET				
STATIONS	Full EPN+ IGS CORE	Full EPN	Part EPN	Part EPN + IGS(8)		Full EPN				
ORBITS	JPL R2 (prelim.)	CODE R2	CODE R2	CODE R2		CODE R2				
ANTENNAS PCV	IGS08	IGS08 + IND.	IGS08 + IND.	IGS08 I	IGS08+ IND	IGS08	IGS08+ IND	IGS08		
IERS	2010	2010	2010	2010			2010			
GRAVITY	EGM08	EGM08	EGM08	EGM08		EGM08				
TROPOSPHERE	ZTD (5min)	ZTD (1h)	ZTD (1h)	ZTD (1h)		ZTD	ZTD (1h)			
Estimated Param	GRAD (5min)	GRAD (6h)	GRAD (6h)	GRAD (24h)		GRAD 10	GRAD in Zenith (24h)			
MAPPING FUNCTION	VMF1	GMF VMF VMF	GMF	GMF	VMF1	VMF1				
ZTD/GRAD time stamp	hh:30 24 estimates/day	hh:30 24 estimates/day	hh:30 24 estimates/day	hh:00 (and hh:30) 24 (+24) estimates/day		· · · · ·				
IONOSPHERE	(HOI included)	CODE (HOI included)	CODE (HOI included)	CODE (HOI included)		CODE IONEX + IGRF11 (HOI included)				
REF. FRAME	IGb08	IGb08	IGb08	IGb08		IGb08				
OCEAN TIDES	FES2004	FES2004	FES2004	FES2004		FES2004		FES2004		
T-ATML	NO	NO	YES	YES YES		YES		YES YES YES		
NT-ATML	NO	NO NO YES	NO	NO	YES	YES	NO	NO		
ELEV. CUTOFF	3	3	3	3	3		5			
Delivered SNX/TRO Files	0835-1772	836-1771	835-1816	835-	835-1772 835-17		835-1771			
[from week to week]	sensenarcen									



- GLONASS:
 - available since 2003, only used in solutions by LPT and IGE
- **Different antenna PCV corrections** used in the uploaded solutions ("type mean" and "type mean + individual)
 - Available solutions offer the possibility to elaborate the difference and generate corrections
- Orbits are mostly homogeneous (CODE Repro2) with exception of ASI (using JPL reprocessed orbits)
- Mixture of solutions with or without correction for Non-Tidal-Atmospheric Loading (NT-ATML)
 - removed on NEQ-Level for MUT





Available from BKG Server

<u>http://igs.bkg.bund.de</u> <u>ftp://igs.bkg.bund.de/EPNrepro1/benchmark</u>/1381 ftp://igs.bkg.bund.de/EPNrepro1/products/www ftp://igs.bkg.bund.de/EPNrepro2/products/www

- Products are used to derive updated coordinates and velocities for the entire EPN
- Used by the Troposphere Coordinator for the Evaluation of climate models





- Many AC put a lot of effort and man power into the generation of the reprocessed products
- The products are used to improve the long time products of the EPN
- With the introduction of the ITRF14/IGS14 a new reference frame is introduced
- Reprocessing activities of the IGS are yet not expected for the next years
- Another reprocessing (EPN-Repro3) should be synchronized with the activities of the IGS
- The need should be carefully evaluated

